


Colorado COAL

FACT SHEET

The total value of coal produced in 2006 is estimated to be \$974 million.



Bowie Resources portal for the No.3 Mine, Delta County (photo by Chris Carroll)

EMPLOYMENT

- Colorado has 2,060 coal miners: the most since 1988.
- The average coal production is 8.52 tons per miner-hour, one of the most efficient rates in the nation.

Uses of coal

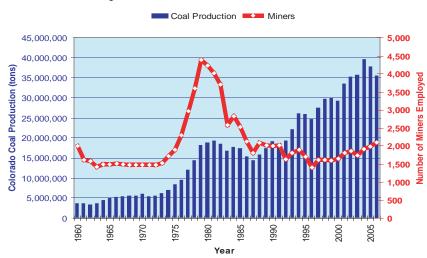
- Electricity generation in power plants
- Cement and steel-making processes
- Coalbed methane and coal gasification

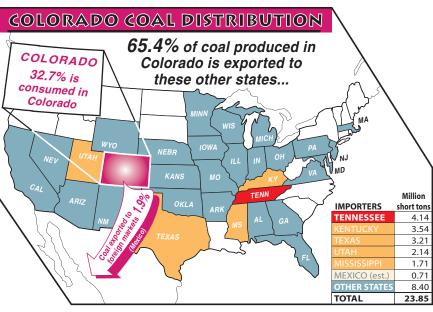
Distribution and consumption

- 65.4 percent of Colorado's coal is shipped by rail to Tennessee, Kentucky, Texas, Utah, Mississippi, and other states.
- 13 Colorado power plants consumed 19.37 million tons of coal in 2006, generating 37.5 million megawatt-hours of electricity. Most of this coal is from Colorado, but some is from Wyoming.

PRODUCTION

- Colorado is ranked 7th in coal production in the U.S.
- 10 Colorado coal mines produced 35,490,337 short tons of coal in 2006, the 4th best production year ever.
- Over 9.2 million short tons of coal were produced in Delta County in 2006.
- Bowie Mine #3 (Delta Co.), and King Coal Mine (La Plata Co.), set new coal production records in 2006.



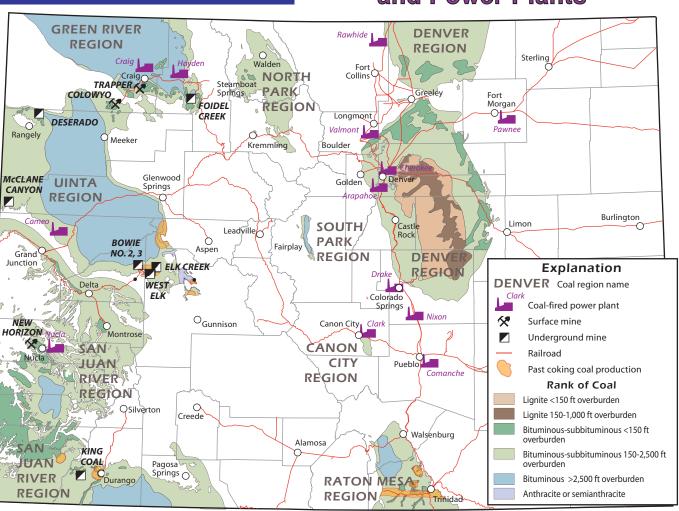


COLORADO COAL QUALITY



- Coal produced in Colorado is low in sulfur and ash content.
- Colorado's "clean coal" can be used at power plants without the added cost of washing.
- Colorado coal is also very low in mercury and arsenic.
- Western U.S. coal contains less sulfur than eastern coal.

Coal Mines, Coal Rank, and Power Plants



For more information on coal resources and coal mining visit:

- Colorado Geological Survey Mineral and Energy Resources, http://geosurvey.state.co.us/Default.aspx?tabid=228
- U.S. Geological Survey Energy Resources Group, http://energy.cr.usgs.gov/coal/index.htm
- Colorado Division of Reclamation, Mining and Safety, http://mining.state.co.us/



Colorado Geological Survey 1313 Sherman St., Rm. 715 Denver, CO 80203 (303) 866-2611

http://geosurvey.state.co.us/